#### Anbar Journal Of Engineering Science©Vol 8 (2019) 61 - 66



Anbar Journal Of Engineering Science©

journal homepage: http:// http://www.uoanbar.edu.iq/Evaluate/



# **Euphrates River Water Quality Studies in Iraq: Critical Review**

# Wahran M. Saod a\*, Emad A. Mohammed Salih Al-Heety b, Areej H. Hussen<sup>c</sup>

<sup>a\*</sup> Department of Chemistry, College of Science, University of Anbar, Anbar - Iraq
<sup>b</sup> Department of Applied Geology, College of Science, University of Anbar, Anbar - Iraq
<sup>c</sup> Ministry of Environment, Anbar- Iraq

#### PAPER INFO

Paper history: Received ... ... ... Received in revised form ... ... ... Accepted ... ... ...

*Keywords:* Water Quality; Euphrates; River; Review; Iraq.

#### ABSTRACT

The published studies about the water quality of Euphrates River in Iraq till now have been reviewed critically. The revision of the published researches depend upon several bases including the period of samples collection, the number of sampling stations, water samples collection method, the analytical techniques employed to measure and analyze the results. This critical study concluded that the need to follow a specific protocol in selection sampling sites, how the samples are collected, how samples are analyzed, and pay attention to quality assurance and quality control during sample collection, preservation and analytical procedures.

© 2019 Published by University of Anbar Press. All rights reserved.

# 1. Introduction

The Euphrates River stems from Turkey, streams through Syria and meets the Tigris in Iraq to form the Shatt al Arab, which flows into the Arabian Gulf. The Euphrates River is the longest and one of the most important rivers in history of South-western Asia in terms of basin area and length, and the second in terms of water volume. Forty percentage of the river exists in Turkey (about 1230 km), whilst the rest percentage is separated into two parts, 25% being in Syria (about710 km) and 35% in Iraq (about 1060 km) (1). Iraq needs Euphrates water for nourishment production and local water supply more than it needs it for energy generation. Iraq has developed series of dams, reservoirs, and controllers along Euphrates River. However, Iraq has had issues with water amount and quality, particularly after upstream dam construction. The salinity that steadily rises along the river intensifies the circumstances. Likewise, diminish in the amount of water from the Euphrates is considered as a continuous issue in Iraq (2). Because the water quantity that comes the Euphrates River in Iraq depend primarily on the upstream State (Turkey) and riparian State (Syria), in other words, outside the control of the downstream State (Iraq), we must to focus on the protection of water quality to ensure the preservation of water contained quantities of the Euphrates River as much as possible. Water quality is defined as a measure that can assess the utilization of water for various purposes utilizing physical, chemical and biological parameters. Water quality plays a central part in all aspects of living life forms in the earth which attracts consideration of environmental researchers, ecologist, hydrologist, watershed manag-

<sup>\*</sup> Corresponding author. Tel.: +9647816086990

E-mail address: sc.wahran.s@uoanbar.edu.iq

ers, and agricultural scientists. Water quality changes in view of site, time, climate, and presence of contamination sources. Keeping up appropriate water quality is challenging task basically because of nearness of point and non-point sources (NPS) of contamination (3). The objective of this review is to examine to what extent criteria are applied in selection of sampling period, number of sampling stations, samples collection method, type and number of water quality parameters, analytical techniques and extent of discussion the results.

#### 2.Material and method

## 2.1. Reviewed literature

This review is based on the analysis of 34 peerreviewed papers and published studies which were published between 2008 and 2015. Papers relevant to the water quality were only considered and excluded the researches that focus on the contamination of river sediments and aquatic organisms. Although it was attempted to completely include all published studies, such full completeness was not possible to achieve due to lack of availability of published researches before 2008. The studies were classified according to the data acquisition that used into two groups:

1. Studies that relied on analysis of data collected by governmental institutions such as Ministry of Water Resources, Ministry of Environment and others (2,4,5,6,7,8,9, 10, 11, 12,13). These studies represent 33% of the all reviewed studies.

2. Studies that depended on the data collected by the author (s), (14, 15, 16,17,18; 19,20,21, 22,23, 24,25; 26, 27,28, 29,30, 31; 32; 33,34,35,9). These studies form 67% from all reviewed publications.

3.Standards of critical review

### 3.1. Sampling period

The surface water is one of the hydrological cycle components and its quantity and quality affected by and affect the other components, such as, rainfall, groundwater.... etc. The water quality of rivers undergoes seasonal variation due to the mutual relations between the hydrologic cycle components. The sampling period is the period during which the water quality is monitored and the water samples are collected. The sampling period can have a substantial impact on obtained results. Information on the sampling period is provided in 87% of the reviewed articles. The researchers gave data of very different degrees of accuracy, ranging from the correct sampling date (announced sampling month and season) to rather uncertain data (described sampling year and did not report the sampling date), Figure 1. Forty-four percentage of analyzed articles relied on monthly sampling for the collection of water samples. The monthly sampling ranged from one month to twelve months (Hydrologic or water Year), Figure 2. The U.S. Geological Survey defines the water year as "the 12-month period October 1, for any given year through September 30, of the following year. The water year is designated by the calendar year in which it ends and which includes 9 of the 12 months. Thus, the year ending September 30, 1999 is called the "1999" water year". Only 26% of reviewed articles used the hydrologic or water year as a standard for water sampling. 55% of the analyzed publications focused on analyzing the temporal variation (monthly, seasonal and yearly) of water quality parameters measurements and concentration.

#### 3.2. Selection of sampling sites

The controlling guideline for site selection is that information can be gathered that precisely delineate the intentional conditions, (for example, time of year and flow rate or stage) of the aqueous system being studied with respect to study destinations (USGS, 2006). Eighty-five percentage (85%) of the reviewed publications did not provide any information about sampling sites selection process. The other reviewed publications used the barrages along the river as a sampling site, such as Al-Hindia and Al-Ramadi barrages (8), (19) and other authors selected the river discharge gaging stations as a sampling site, such as Qaiam and Kufa (6) (31). 93% of the analyzed publications collected the water samples from more than one sampling site and 7% sampled water from one sampling site (6), (31), Figure 3.

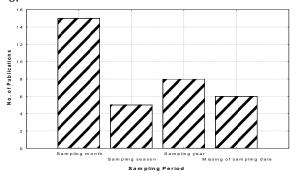


Figure 1. Classification of reviewed publications according to sampling period

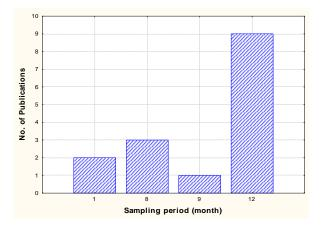
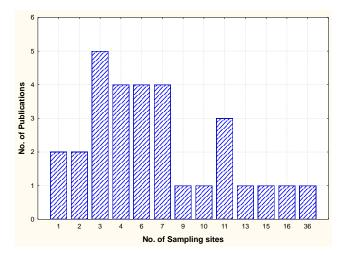


Figure 2. Classification of reviewed publications according to number of sampling month.



**Figure 3.** Classification of reviewed publications according to number of sampling sites.

## 3.3. Sampling frequency

For the purpose of this critical study, the sampling frequency is defined as number of the samples that are collected in one sampling site. In 21% of the analyzed publications it was specified how many samples were sampled at one site. In summary, 12%, 6% and 3% of the reviewed publications employed sample size of 2, 3 and several, respectively. The remaining publications 79% did not state the sample frequency.

#### 3.4. Samples collection

The collection of representative samples is generally accomplished through the use of number of samplers or techniques. These sampling techniques include Kemmerer bottle, Bacon bomb sampler, Dip sampler and Direct method. Thirty percent of the publications used the direct method to collect the water samples. In this sampling technique, the water samples collect from the surface directly into the sample bottle. For shallow stream stations, collect the sample under the water surface while pointing the sample container upstream; the container must be upstream of the collector. In the remaining publications (70%), there is no information about how the water samples were collected.

#### 3.5. Sample packaging and transport

Once samples have been collected, several procedures should be followed. (1) Transfer the sample(s) into suitable labeled sample containers, (2) Preserve the sample if appropriate, or use prepreserved sample bottles, (3) Cap the container, place in a ziploc plastic bag and cool to 4 C, (4) Record all pertinent data in the site logbook and on field data sheets and (5) Decontaminate all sampling equipment prior to the collection of additional samples with that sampling device. In the reviewed publications, little attention has paid to samples packaging and transport. 18% of the used publications described sample packaging in general without any details. The remaining publications (82%) did not describe the sample packaging and transport. One publication only explained transfer the samples to the laboratory (21).

### 3.6. Analytical procedures

The analytical procedures include preparation of sample for analysis, selection the suitable equipment or instrument, chemical analysis technique, calibration the equipments and instruments using standard or reference materials. 51% of the publications followed the standard cookbooks while the remaining publications did not that. The majority of the publications that did not follow the standard cookbooks were based on data available from other sources.

#### 3.6. Quality assurance/ Quality control

The quality assurance (QA) is an integrated management system to ensure that Quality control (QC) system is in place and working as intended. QC is a set of routine technical activities performed whose purpose is essentially error control with the use of QC samples such as blanks and spikes. Together, QA and QC help us to produce data of a known quality (e.g., precision, accuracy) and enhance the credibility of reported results (36). Based on QA procedures, all data must be archived on field data sheets or inside site logbooks and all instrumentation must be worked due to the operating instructions as supplied by manufacture, unless otherwise specified in the work plan. Instruments must be tested and calibrated before collection of samples and they should be reported. (37), (38). On the basis of the reviewed publications, it seems fair to state that very little attention has been paid to quality assurance (QA) during planning and performing of the sample collection, preservation and analytical procedures.

## 4.Discussion

With respect to sampling period, there is no set rule. The selection of sampling period depends on the aim of the study. If the aim of the study is assessment of the river is polluted or not, the sampling period ranges from day to month is suitable. The sampling period of one water year is suggested if the objective of the study is studying the temporal variations of water quality and impact of the climate elements on it. Identification of pollution sources require sampling period brings many years. The criteria applied for the selection of sampling sites, were of very different nature and inherently related to the respective study's aim (39). Sampling situations vary widely, therefore, no universal sampling procedure can be recommended [39]. Locality, distribution, and number of sampling stations can influence the quality and applicability of the subsequent information. In term of frequency of sampling, a few samples are taken from one sampling site are required to avoid point impacts and to give representative results (2), (39). Regarding the samples collection, there are several field manuals for the collection of water quality samples were published by different organizations such as, US Geological Survey (USGS), US Environment Protection Agency (USEPA), World Health Organization (WHO), .... etc. With respect sampling packaging and transport, there are several procedures to package and transport the water samples were published by USGS and USEPA and other organizations. In term of the analytical procedures (methods), these procedures are included in standard cookbooks by the U.S. Environmental Protection Agency (US EPA) and

American Public Health Association (APHA). On the basis of the publications currently available, it seems fair to state that in most cases little attention has been paid to quality Assurance (QA) during planning and performing of the sample collection and preservation in contrast to analytical procedures.

## 5. Conclusions and recommendations

There is a critical lack of standardization and documentation of sample collection preservation and analysis in water quality of Euphrates River in Iraq. An important factor contributing to these shortcomings is the insufficient scientific culture in this domain. There is no attention has been paid to quality assurance (QA) and quality control (QC) of sample collection, preservation and analytical procedures. To ensure acquisition of real results representative of water quality of the Euphrates River in the future, we recommend to follow standard protocols in selection of water sampling sites, sample collection, preservation and transport and selection of the suitable analytical methods. We recommend also to pay attention to quality assurance (QA) and quality control (QC) of sample collection, preservation, transport and analytical procedures.

#### References

(1) Frenken, K. Irrigation in the Middle East region in figures. AQUASTAT survey 2008, Water Reports. 2009;34: Rome: FAO, ISBN-9789251063163.

(2) Al-Bomola, A. H. *Temporal and spatial changes in water quality of the Euphrates River-Iraq.* Unpublished doctoral dissertation. Lund University, Sweden.2013:147p.

(3) Giri, S., & Qiu, Z. Understanding the relationship of land uses and water quality in Twenty First Century: A review. *Journal of Environmental management*.2016;173:41-48.

(4) Thair, S. K., Abdul Hameed, M. J., Ayad, S. M. Prediction of water quality of Euphrates River using artificial neural network model (Spatial and temporal study). *International Research Journal of Natural Sciences*.2014;2: 25-38.

(5) Al-Shujairi, S. O. Develop and apply water quality index to evaluate water quality of Tigris and Euphrates Rivers in Iraq. *International Journal of Modern Engineering Research*.2013;3: 2119-2126.

(6) Al-Bahrani, H. S. Water quality deterioration of the Euphrates River before entering Iraqi lands. *WIT Transactions on Ecology and the Environment*. 2014a; 182:3-13.

(7) Al Saleh, H. A. Assessment of water quality index for Euphrates River within Babylon Province, Iraq During the period 2007-2013. *International Journal of Civil Engineering and Technology*.2014; 5:41-50.

(8) Al-Bahrani, H. S. Spatial prediction and classification of water quality parameters for irrigation use in th Euphrates River (Iraq) using GIS and satellite image analysis. *Int. J. Sus. Dev. Plann.* 2014b; 9: 389-399.

(9) AbdulAbbas, M. A. Study the effect of the scarcity of water and the use of water of dams and lakes on the Quality of the Shatt Al-Kufa for irrigation purposes. *Journal of Babylon University/Engineering Sciences*, 2012: 20, 354-368 (in Arabic).

(10) Ibrahim, M. A. Assessment of water quality status for the Euphrates River in Iraq. *Eng. & Tec. Journal.* 2012;30: 2536-2549.

(11) Mustafa, A. S. Evaluation of water quality parameters in the Euphrates River within Ramadi City and Al-Dhiban Canal. *J. of University of Anbar for Pure Science*. 2009; 3: 25-36.

(12) Jahad, U. A. Evaluation of water quality index for irrigation in the North of Hilla City by using the Canadian and Bhargava methods. *Journal of Babylon University / Engineering Sciences*.2014 ;22: 346-353.

(13) Obais, A. A., & Al-Fatlawi, A. H. (2012). Assessment and monitoring of Shatt Al-Hilla River within the middle Euphrates region. *Journal of Babylon University / Engineering Sciences*, 20, 994-1004.

(14) Salah, E.A., Turki, A. M., & Al-Othman, E. M. Assessment of water quality of Euphrates River using cluster analysis. *Journal of Environmental Protection*. 2012;3: 1629-1633.

(15) UN-ESCWA & BGR (United Nations Economic and Social Commission for Western Asia. Bundesanstalt für Geowissenschaften und Rohstoffe. 2013. Inventory of Shared Water Resources in Western Asia, Beirut.

(17) Nouar Shamout, M., & Lahn, G. (). The Euphrates in crisis: Channels of cooperation for a threatened River,"Energy, Environment and Resources, Chatham House, The Royal Institute of International Affairs.2015.

(18) AQUASTAT Survey. Irrigation in the Middle East region in figures: Euphrates–Tigris River Basin," FAO AQUASTAT. 2008;10p.

(19) Salman, J. M., & Nassar, A. J. Variation of some physico-chemical parameters and biodiversity of Gastropods species in Euphrates River, Iraq. *International Journal of Environmental Science and Development.* 2014; 5: 328-331.

(20) Salah, E.A., Turki, A. M., & Al-Othman, E. M. Assessment of water quality of Euphrates River using

cluster analysis. *Journal of Environmental Protection*. 2012;3: 1629-1633.

(21) Salman, J. M., & Hussain, H. A. Water quality and some heavy metals in water and sediments of Euphrates River, Iraq. *Journal of Environmental Science and Engineering*, 2012; A 1: 1088-1095.

(22) Al-Heety, E.A., Turki, A. M., & Al-Othman, E. M. Assessment of the water quality index of Euphrates River Between Heet and Ramadi Cities, Iraq. *International Journal of Basic & Applied Sciences IJBAS-IJENS*.2011a; 11: 38-47.

(23) Al-Heety, E.A., Turki, A. M., & Al-Othman, E. M. Physico-chemical assessment of Euphrates River between Heet and Ramadi Cities, Iraq. *Journal of Water Resource and Protection*.2011b; 3:812-823.

(24) Buhlool, M. A., Al-Rekabi, H. Y., & Al-khafaji, B. Y. Applied of CCME water quality index for evaluation of water quality of Euphrates River for irrigation purposes in Al-Nassiryia city. *J. Thi-Qar Sci.* 2014;37-43.

(25) AL-Dosouri, S. Y. Physical and chemical study of Marij valley water source and effect of Euphrates River in Hit Area. *Iraqi Journal of Desert Studies*, 20113; 147-158, (in Arabic).

(26) AL-Thamiry, H. A. K., Haider, F. A., Al-Saadi, A. J. Salinity variation of Euphrates River between Ashshinnafiyah and Assamawa Cities. *Journal of Engineering*. 2013;19: 1442-1466.

(27) Al meini, A. K. A Proposed index of water quality assessment for irrigation. *Eng. & Tech. Journal*.2010; 28:6557-6579.

(28) Ali, H. A., & Al-Mahdawi, M. M. Phytoplankton diversity and pollution index in north part of Euphrates River, Iraq. *Iraqi Journal of Science*.2015;56: 2223-2236 (in Arabic).

(29) Husain, A. D. Study of chemical and physical properties of Euphrates, wells and springs water of Heet and Ramadi and their suitability for irrigation. *Journal of University of Anbar for Agricultural Sciences*. 2010; 8: 66-76 (in Arabic).

(30) Al-Dhamin, A. S., Mahmood, M. B., Rabee, A. M., & Fadhel, L. Z. The effect of Al-Tharthar –Euphrates Canal on some ecological properties of Euphrates River. *Iraqi Journal of Science*. 2012:53: 52-61.

(31) Ali khan, H. A. Evaluation of oil and grease contamination of Euphrates River in AL Kufa River station during 2010-2011. *Al-Qadisiya Journal for Engineering Sciences*.2014;7: 41-55.

(32) Zaidan, T. A., Rahman, I. A.K & Saod, W. M. An environmental study of chemical and physical pollutants in Euphrates River water in Ramadi and Fallujah. *Journal of University of Anbar for Pure Science*, 2009; 3: 39-48 (in Arabic). (33) Hasan, H. K., Yaqoob, R. R., & Salman, H. A. The hydrology of the tributary streams to the Shatt-al-Arab. *Journal of Arts of Basrah*. 2013; 67:440-464 (in Arabic).

(34) Rahman.I.A.K., Zaidan.T.A., Saod.W.M., Study of some bacterial contaminants in the Euphrates River and the lakes of Therthar and Habbaniah. Journal of University of Anbar for pure Science. (2009). (3). I SSN: 1991-8941. In Arabic

(35) Saod W. M., Rashid F.A., Turki A.M. Al-Taee.M. J. Water quality indices for Euphrates River. *Online Journal of Veterinary Research*. (2019); 23 (5):407-413.

(36) Zhang, C. C. Fundamentals of environmental sampling and analysis. John Wiley & Sons, Inc.2007.

(37) U.S. Environmental Protection Agency. Characterization of Hazardous Waste Sites – A Methods Manual: Volume II. Available Sampling Methods. Second Edition. 1984; EPA/600/4-84-076.

(38) U.S. Geological Survey. National Handbook or Recommended Methods for Water Data Acquisition. Office of Water Data Coordination Reston, Virginia;1977.

(39) Tarricone, K., Wagner, G. & Klein, R. Toward standardization of sample collection and preservation for the quality of results in biomonitoring with trees – A critical review. *Ecological Indicators*, 2015;57: 341-359.